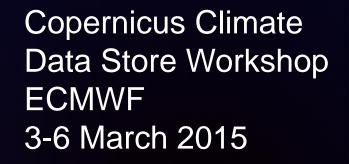
# DATA ACCESS AT EUMETSAT





Harald Rothfuss

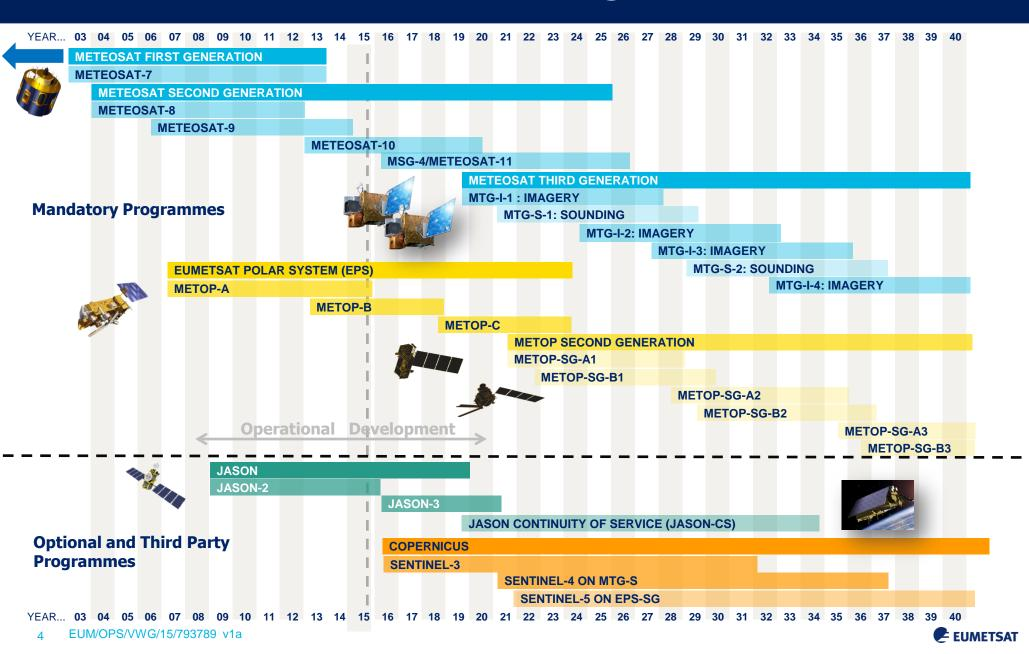
- 1. Introduction to EUMETSAT
- 2. EUMETSAT Data Access Principle
- 3. Earth Observation Portal and provided services
  - Interoperability with Partners
  - Single sign-on registration service
  - Data Delivery Mechanisms
- 4. Experience and Recommendations



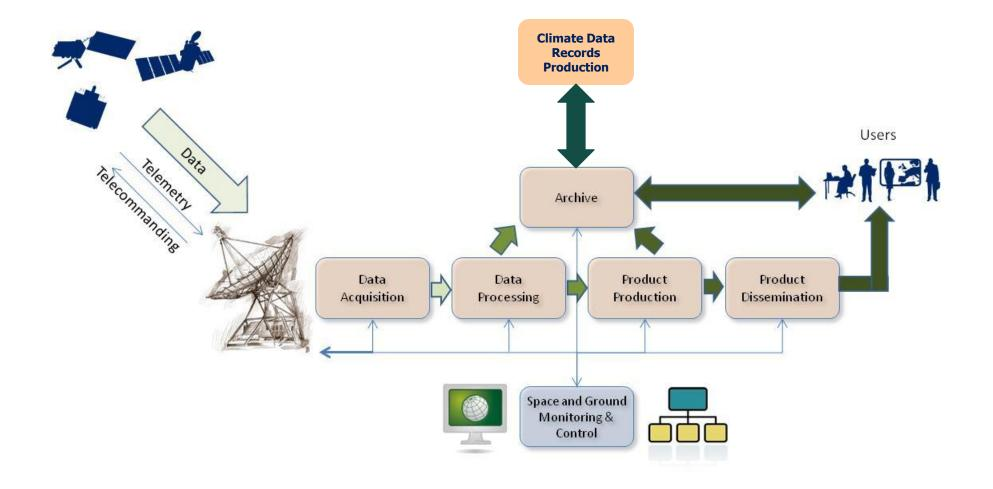
- The primary objective is to establish, maintain and exploit European systems of operational meteorological satellites, taking into account as far as possible the recommendations of WMO
- A further objective is to contribute to the operational monitoring of the climate and the detection of global climatic changes



#### **Introduction to EUMETSAT - Programmes Overview**



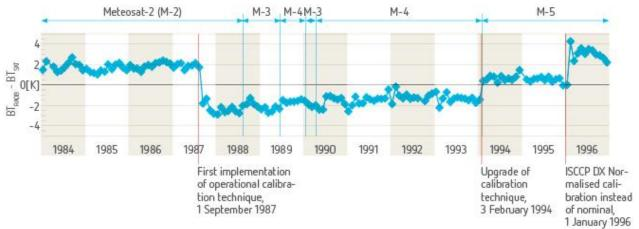
#### Satellite & overall system architecture





## **Scope of EUMETSAT Climate Monitoring Activities**

- Re-calibration and cross calibration of historical data;
- Production and scientific quality analysis of Fundamental Climate Data Records;

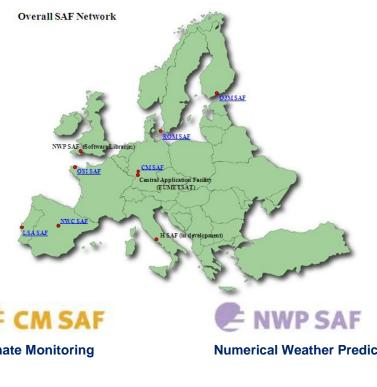


- Production and scientific quality analysis of Thematic Climate Data Records;
- Delivery to users/projects with comprehensive documentation;
- Support to European research projects (ERA-CLIM2, QA4ECV, FIDUCEO, GAIA-CLIM);
- Development of methods for maturity/quality/capacity assessment (CORE-CLIMAX, SCOPE-CM)
- International coordination: WMO, CEOS-CGMS, WCRP



## **Application Ground Segment of EUMETSAT**





#### P NWC SAF

Support to Nowcasting and Very Short Range Forecasting

Led by Agencia Estatal de Meteorologia Spain



Land Surface Analysis

Led by Portuguese Meteorological Institute

COSI SAF

**Ocean and Sea Ice** 

Led by Meteo France



**Ozone and Atmospheric Chemistry Monitoring** 

Led by Finnish Meteorological Institute

CM SAF

**Climate Monitoring** 

Led by Deutscher Wetterdienst Germany

**ROM SAF** 

**Radio Occultation Meteorology** (formerly GRAS SAF)

Led by Danish Meteorological Institute

Numerical Weather Prediction

Led by Met Office (UK)



Support to Operational Hydrology and Water Management

Led by Italian Meteorological Institute



#### **1. Introduction to EUMETSAT**

#### 2. EUMETSAT Data Access Principle

- 3. Earth Observation Portal and provided services
  - Interoperability with Partners
  - Single sign-on registration service
  - Data Delivery Mechanisms
- 4. Experience and Recommendations



#### **EUMETSAT Data Access Principle**

- EUMETSAT aims to promote the availability and use of near real-time and archived data for a wider global user community
- This is achieved through the provision of:
  - an online catalogue using interoperable standards
  - a single entry point for service registration
  - freely available web imagery
  - delivery mechanisms using commercially available reception station equipment
  - the use of agreed standard data formats (WMO standards & communityspecific de-facto standards)
  - Persistent Identifiers (DOI) for Climate Data Records
- Use of international standards in data discovery and access allows for easier data exchange with other satellite operators and data providers



- **1. Introduction to EUMETSAT**
- 2. EUMETSAT Data Access Principle
- 3. Earth Observation Portal and provided services
  - Interoperability with Partners
  - Single sign-on registration service
  - Data Delivery Mechanisms
- 4. Experience and Recommendations

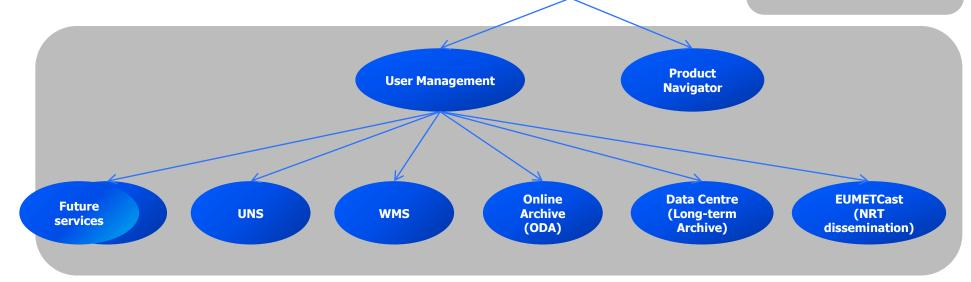


### **EO-Portal Interoperability**

The EO Portal allows **Discovery**, **Search and Ordering** of EUMETSAT's own Missions data/products as well as these from Partners Organisation (ESA, NOAA, CNES, etc.)



It also integrates the EUMETSAT legacy systems.





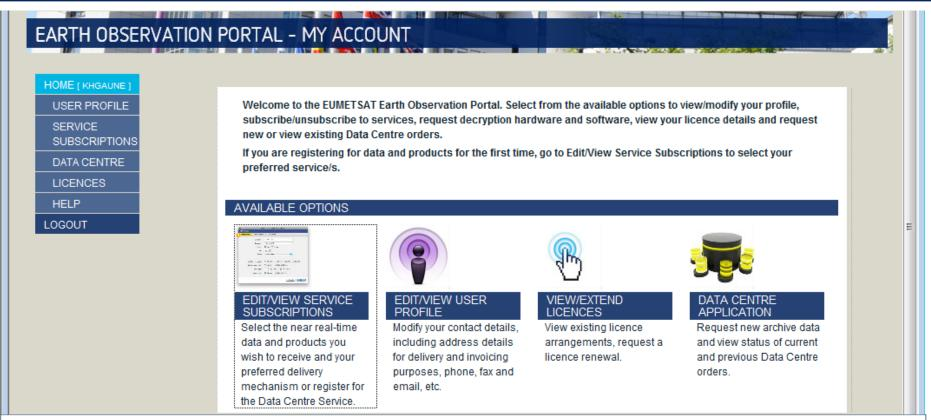
#### **Clearinghouse – Overview of implemented Standards**

#### Supported OGC/ESA/HMA, WMO, INSPIRE Standards:

- OGC 07-006r1, OpenGIS Catalogue Service 2.0.2, supporting the Dublin Core based information model
- OGC 07-045, OpenGIS Catalogue Service 2.0.2 ISO Metadata Application Profile 1.0
- OGC 07-038, OGC Cataloguing of ISO Metadata (CIM) using the ebRIM profile of CS-W
- OGC 06-131, EO Products Extension Package for ebRIM Profile of CSW 2.0
- OGC 06-080, GML Application Schema for EO Products
- OGC 06-141, Ordering Services for Earth Observation Products
- OGC 03-109r1, OGC Web Map Service 1.3.0
- OGC 07-063r1 OpenGIS WMS EO Application Profile (partial)
- OGC 07-118, OGC/HMA User Management [OGC 07-118]
- INSPIRE Metadata Implementing Rules: Technical Guidelines based on EN ISO 19115 and EN ISO 19119 1.2 (full implementation with PN 2.0)
- INSPIRE DS: Technical Guidance to implement INSPIRE Discovery Services (full implementation with PN 2.0)
- WMO/WIS z39.50/SRU ISO19115
- EO Portal SOAP WS-S
- SAML 2.0 ECP Profile with SOAP Binding
- SAML 2.0 Web Browser SSO Profile with HTTP Redirect/Post Binding



## **EOP – User Registration and Single Sign On**



#### After Creating an EOP Account, users can login to the EOP to:

- Modify service subscriptions (e.g. Add EUMETCast service)
- Order archived data from the Data Centre and view existing order status
- View data access *licensing arrangements*
- Access User Notification Service (UNS) subscriptions (new feature to be implemented in 2015)

- A subset of the data provided by EUMETSAT is subject to licensing terms and conditions, in accordance with EUMETSAT Data Policy.
- The licensing process is part of the registration process. During the registration process, users are prompted to submit license relevant information.



## **Product Navigator – Data discovery at your fingertips**

PRODUCT NAVIG	ATOR							
SEARCH SIMPLE SEARCH EXTENDED SEARCH BROWSE BY THEME SETTINGS	transmissions in 12 spect	osat SEVIRI image tral channels. Leve	SG - 0 degree 📄 💽 🕃 ଲ 🖡 🏪 data. The data is transmitted as High Rate I 1.5 image data corresponds to the geolocated and eady for further processing,					
HELP FEEDBACK	Description Categoris	sation Distributio	n Metadata					
RESET	Collection Reference:	EO:EUM:DAT:N	/ISG:HRSEVIRI					
	Collection Name:	High Rate SEVI	RI Level 1.5 Image Data - MSG - 0 degree					
	Acronym:	HRSEVIRI, MSG15						
	Description:	Rectified (level 1.5) Meteosat SEVIRI image data. The data is transmitted as High Rate transmissions in 12 spectral channels. Level 1.5 image data corresponds to the geolocated and radiometrically pre-processed image data, ready for further processing, e.g. the extraction of meteorological products. Any spacecraft specific effects have been removed, and in particular, linearisation and equalisation of the image radiometry has been performed for all SEVIRI channels. The on-board blackbody data has been processed. Both radiometric and geometric quality control information is included.						
	Product Status:	Operational						
	Date:	creation:	2009-03-23					
		revision:	2010-09-21					

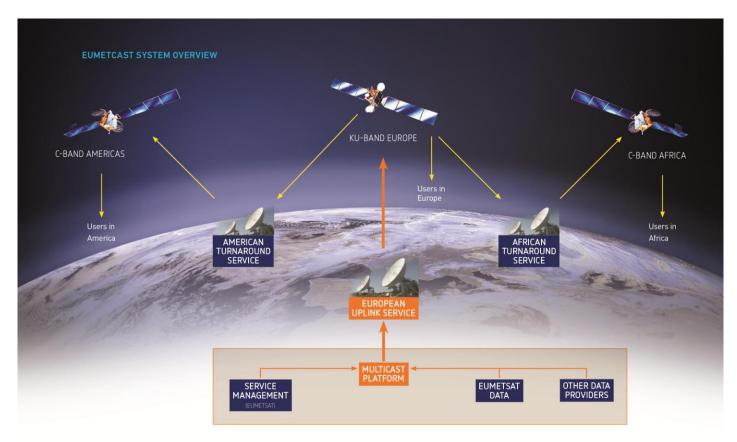
#### **Key Features:**

- Provides metadata descriptions, data provider and data access information.
- Includes all EUMETSAT products and thirdparty products distributed on EUMETCast and from the Archive.
- Uses open standards (e.g. OGC, Inspire) for catalogue interoperability with other organisations.

http://navigator.eumetsat.int



#### **EUMETCast Data Delivery**



#### Service Status Dec 2014:

- 40 Data Providers
- 330 Different Data Collections
- 4251 user stations world-wide

**Bandwidth Status Dec 2014:** 

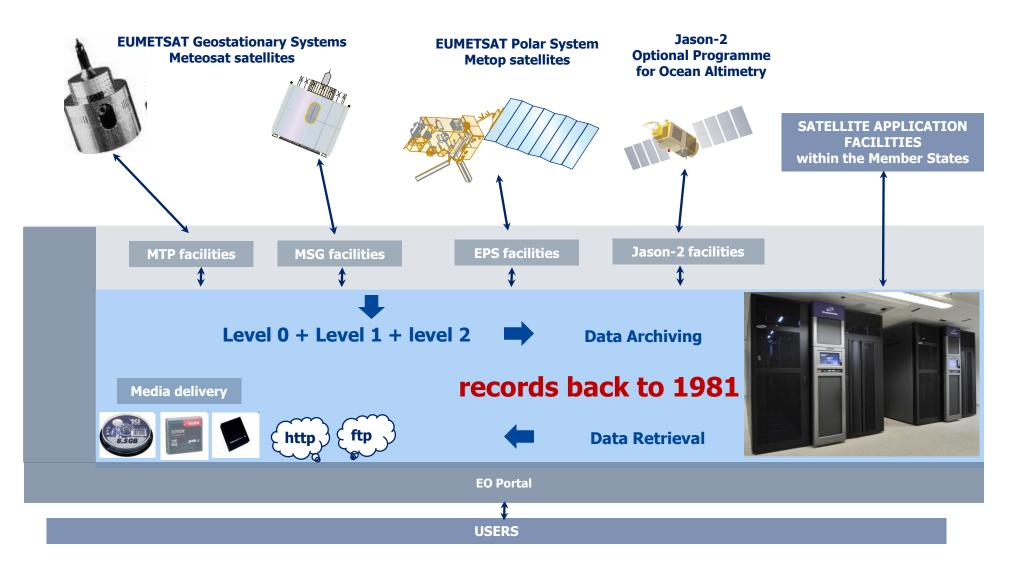
- 22.5 Mbps EUMETCast-Europe
- 2.6 Mbps EUMETCast-Africa
- 1.8 Mbps EUMETCast-Americas

#### **Key Features:**

- Off-the-shelf, commercially available DVB reception components
- One-stop-shop: many data streams via one station
- Secure delivery: multicast to a specific user, or group of users
- Handling many file formats, high and low volume data and supporting hightimeliness delivery requirements
- Worldwide coverage through GEONETCast partnership

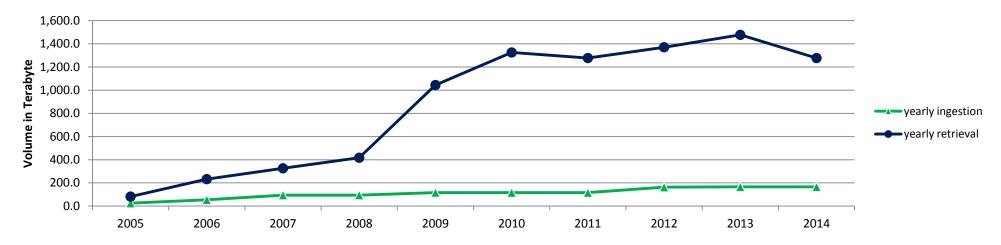


#### **EUMETSAT Data Centre – Long Term Archive**





## **EUMETSAT Long Term Archive**



**EUMETSAT Data Centre** 

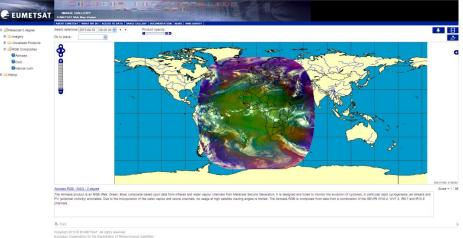
- Ordering is free of charge and available 24 hours after sensing
- All EUMETSAT Satellite data including Climate Data Records (CDR)
- > 1 Petabyte in the archive
- Long-Term Data Preservation in practice since 1995;
- Disaster resilient 3rd Copy

- Ordering post-processing options
  - Band-subsetting
  - Region of Interest Selection
  - Delivery format selection
  - => reduce delivery vol. by a factor 4
- NetCDF CF format available for most ordered data and CDR's



### **EO-Portal & WMS integration**

- A pilot for a new service to visualise EUMETSAT satellite data will be launched end of Q1 2015.
- The service makes use of the OGC Web Map Service (WMS) specification, which allows users to see satellite imagery in a standard, interoperable way.
- Key features of the WMS
  - Provides a simple view of EUMETSAT's satellite products
  - Allows easy regional selection, overlay of products on World Map background
  - Imagery available in various formats
  - OGC standards allow for easy exchange of imagery between web map viewer providers



 This new service is intended to replace the existing web imagery service, featuring a selection of Meteosat and Metop imagery, RGB composites and other visualised products.



## **EO-Portal & New User Notification Service (UNS 2.0)**

# How it will look like:

Ann Nr 🔻	Rev	Seq Nr	Туре	Start Time	End Time	Orbits	Subject	Satellites	Subsystem	Component	Impact	Status
730	1		Planned Maintenance	01/07/2014 02	01/07/2014 02		in-plane-manoeuvre	[Suomi NPP]			data interrupted	
729	1		Service Alert	02/06/2014 14	02/06/2014 19		ground-segment-an	[Aqua,Terra]			data interrupted	
728	1		Service Alert	02/06/2014 14	02/06/2014 20		ground-segment-an	0			data interrupted	
727	1		Service Alert	02/06/2014 13	02/06/2014 16		ground-segment-an	[Suomi NPP]			data interrupted	
726	1		Service Alert	02/06/2014 14	02/06/2014 18		ground-segment-an	[Metop-A,Metop-B,N.			data interrupted	
725	1		Service Alert	02/06/2014 14	02/06/2014 18		ground-segment-an	[Metop-B]			data interrupted	
724	1		Service Alert	02/06/2014 13	02/06/2014 17		ground-segment-an	[Metop-A]			data interrupted	
723	1		Service Alert	02/06/2014 14	02/06/2014 19		ground-segment-an	[Metop-A,Metop-B,N.			data interrupted	
722	1		Planned Maintenance	18/06/2014 16	18/06/2014 20		ground-segment-ma	. [Suomi NPP]			data interrupted	
721	1		Planned Maintenance	17/06/2014 16	17/06/2014 20		ground-segment-ma	. [Suomi NPP]			data interrupted	
720	1		Planned Maintenance	16/06/2014 17	16/06/2014 21		ground-segment-ma	. [Suomi NPP]			data interrupted	
719	1		Planned Maintenance	09/06/2014 14	09/06/2014 14		general-announcem	[Suomi NPP]			data interrupted	
718	1		Planned Maintenance	11/06/2014 10	11/06/2014 12		ground-segment-ma	. [MET-9]			data interrupted	
717	1		Planned Maintenance	11/06/2014 10	11/06/2014 12	•	ground-segment-ma	. [MET-10]			data interrupted	
716	1		Service/Product Enh	17/06/2014 02	17/06/2014 02		new-product	[Metop-B]			data interrupted	
715	1		Service/Product Enh	19/06/2014 02	18/07/2014 02		service-change	0			data interrupted	
714	1		Planned Maintenance	06/06/2014 06	06/06/2014 06		general-announcem	[NOAA-16]			data interrupted	
713	1		Service/Product Enh	16/06/2014 02	16/06/2014 02		new-service	[Meton-B]				

Ann Nr:	717	Product Name
Rev:	1	🖃 🧭 Meteos
Seq Nr :		i 🔓 🎁 🕫
Type:	Planned Maintenance	E
Start Time:	11/06/2014 10:00	
End Time:	11/06/2014 12:00	
Orbits:		
Subject:	ground-segment-maintenance	
Satellites:	[MET-10]	
Subsystem:		
Component:		
Impact:	data interrupted	
Status:		
Text:	Essential ground segment maintenance. During this maintenance period there is a risk of interruption to the 0-degree service.	
Op Service Groups:	Meteosat Services	
Op Service:	0° Service	
Product Group:	0° Meteosat Meteorological Products,0° SEVIRI Level 1.5 Image Data	
Issue Time:	13/06/2014 14:01	

Meteosat Services	
0° Service	

O° Meteosat Meteorological Products
O° SEVIRI Level 1.5 Image Data

 The new UNS web interface will allow users to easily search/filter and display all types of appouncements

LA L	Op Service 0			Sur					
rel	atec	ot o	ิดค	era	tion	al	5 L 2	4/06/2014	16
sa	tellit	es	erv	ice	SSMOS F	Products	1	6/06/2014	10
the ter	Metop/NOAA	Global	GDS-NPP			evel 1,CrlS			
the ter	Metop/NOAA	Regio	RDS-EAR	s	EARS-A	SCAT, EAR	RS 1	6/06/2014	10
the ter	Metop/NOAA	Global	GDS-Meto	р-В	AMSU-/	A Level 1 -	M 1	6/06/2014	
te tere	Direct Reado	200	e	Isea	) AIEO		en	tıŧv	10
the ter	Direct Reado	ut Serv	AHRPT Se	ervice - Me	A-DCS	AHRPT Me	top 1	6/06/2014	10
the	e an	nol	nc	em	ent	typ	e	3/06/2014	15
nmen	Heten/NOAA	Global	GDS-NPP		ATMS L	evel 1.CrlS	5 L 1	3/06/2014	15
				nne					
Lunar	Metop/NOAA Meteosat Ser	Global	GDS-NPP		ATMS L	evel 1,CrlS	5 L 1	3/06/2014	14
			/lall	nter	nan		eo 1	3/06/2014	14
ind se	Meteosat Ser	vices	0° Service	•	0° Mete	osat Meteo	rol 1	3/06/2014	14
		cation S	Serv	vice	• Ał	ert∞	cts 1	3/06/2014	14
stati	Metop/NOAA								
RS-AT		<u> </u>	Serv	<i>v</i> ice	/Pr	ndi	IC	2/06/2014	14
L								106/2014	14
		F	Inh	and	em	nen	t		
				~			•		

otem with

- User registration via the EOP for UNS email messages
- Planned availability: Q2 2015



- **1. Introduction to EUMETSAT**
- 2. EUMETSAT Data Access Principle
- 3. Earth Observation Portal and provided services
  - Interoperability with Partners
  - Single sign-on registration service
  - Data Delivery Mechanisms

#### 4. Experience and Recommendations



#### **Experience and recommendations (I)**

- Data usability: Users generally exhibit a broad range of experience and knowledge on products and services on offer. The provision of related product information on e.g. applicability, limitations etc. is important.
- User grouping e.g. by function or by access characteristics allows prioritisation and optimal use of available resources (e.g. a flexible user quota system on data access).
- Introducing and applying relevant standards where possible is essential for interoperable access and distributed data holdings.
  - **Examples in EUMETSAT:**
  - Various Metadata and Interoperability standards applied to discover, search and order data;
  - NetCDF format following the Climate and Forecast (CF) conventions has been introduced as a delivery format from the Archive across existing missions and will also be used by future missions and for the generated Climate Data Records;



#### **Experience and recommendations (II)**

Easy access to data – starting with product discovery – is key but often not easily provided.

**Current activities at EUMETSAT to further improve:** 

- Provision of a Data Centre web interface, light weight ordering client;
- Enhance user search experience with the Product Navigator by more user friendly GUI with faceted search option and better matching of search results;
- Introduction of Persistent Identifiers (DOI) for improved access and citation of Climate Data Records;
- Existing data tailoring options at EUMETSAT such as spatial and spectral subsetting on ordering – are well accepted. Exponentially increasing data volumes require a stronger information centric approach to reduce data delivery, e.g. via:
  - Improved visualisation of data and CDR's
  - Data filtering
  - Hosted processing





- EUMETSAT: <u>http://www.eumetsat.int</u>
- Helpdesk: <u>ops@eumetsat.int</u>
- Overview of Products and Formats: <u>http://www.eumetsat.int/website/home/Data/Products/index.html</u>
- EO Portal: <a href="http://eoportal.eumetsat.int/">http://eoportal.eumetsat.int/</a>
- Product Navigator: <u>http://navigator.eumetsat.int/</u>
- EUMETCast: <u>http://www.eumetsat.int/website/home/Data/DataDelivery/EUMETCast/index.html</u>
- Data Centre:

http://www.eumetsat.int/website/home/Data/DataDelivery/EUMETSATDataCentre/index.h tml



Thank you

