Insights from 40 years of data services at NCAR's Research Data Archive

Douglas Schuster (schuster@ucar.edu) and Steven Worley (worley@ucar.edu)











Highlights

- What is the RDA?
- Evolution of RDA Services
- User Registration Policies
- Future Directions

What is the RDA?

Purposes

Support climate & weather research at NCAR and UCAR Universities

Collections

- Ocean & atmosphere observations, analyses, reanalyses, operational NWP outputs
- Basic Metrics
 - Established in 1960s
 - 600+ datasets, 8M files, 1.8 PB
 - +70 datasets growing daily monthly

What is the RDA?

- Science educated staff
 - Expert consultants and data engineers
- Free and open access

CISL Research Data Archive http://rda.ucar.edu Managed by NCAR's Data Support Section Data for Atmospheric and Geosciences Research Home Find Data Ancillary Services About/Contact Data Citation Web Service Look For Data:

All Datasets	variable/Parameter	Type or Data
Time Resolution	Platform	Spatial Resolution
Topic/Subtopic	Project/Experiment	Supports Project
Data Format	Location	Recently Added/Updated

Recently Added Datasets: (within the last 6 months)

- NCEP GFS 0.25 Degree Global Forecast Auxiliary "b" Grids Historical Archive Cloud Properties from ISCCP and PATMOS-x Corrected for Spurious Variability Related to Changes in
- Satellite Orbits, Instrument Calibrations, and Other Factors
- NCEP GFS 0.25 Degree Global Forecast Grids Historical Archive NOAA CPC Morphing Technique (CMORPH) Global Precipitation Analyses Version 0.x (June 2014 -
- current
- NCAR CESM Global Blas-corrected CMIP5 Output to Support WRF/MPAS Research
- ERA-20C Project (ECMWF Atmospheric Reanalysis of the 20th Century)

. WCRP and WWRP THORPEX YOTC (Year of Tropical Convection) Project, Single Parameter 3-Hourly Pressure Level Forecast Time Series, Transformed to a Regular 1600 by 800 (N400) Gaussian Grid, **Dynamical Parameters Only**

Other Ways to Explore:

. GCMD Topic: Agriculture • Atmosphere • Biosphere • Climate indicators • Cryosphere • Hydrosphere • Land Surface . Oceans . Paleoclimate . Solid Earth . Spectral/Engineering . Sun-earth Interactions

Get Help

- Frequently Asked Questions
 Reset your password
 A-Z Site Index
- * RDA Users Email List • Email Us

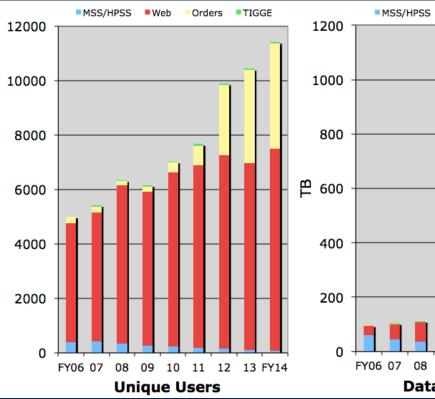
Recent News:

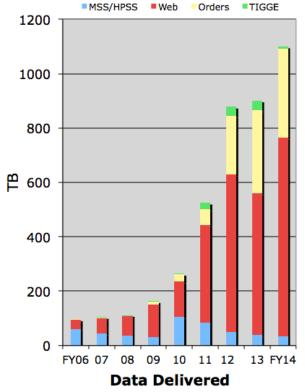
Guidance to WRF users for new NCEP GFS and FNL GRIB2 files rdahelp@ucar.edu has fielded many requests for assistance from WRF users attempting to use the new NCEP

New Dataset: NCEP GF5 0.25 Degree Global Forecast Grids Historical Archive The NCAR RDA now includes a historica archive of the operational NCEP GFS 0.25 degree .

NCEP FNL dataset impacted by recent GF5 overhaul

Effective January 14, 2015, NCEP made some changes to their Global Forecast System (GFS). This impacts ds083.2 ...







Archive ...

Evolution of RDA services

General Goals

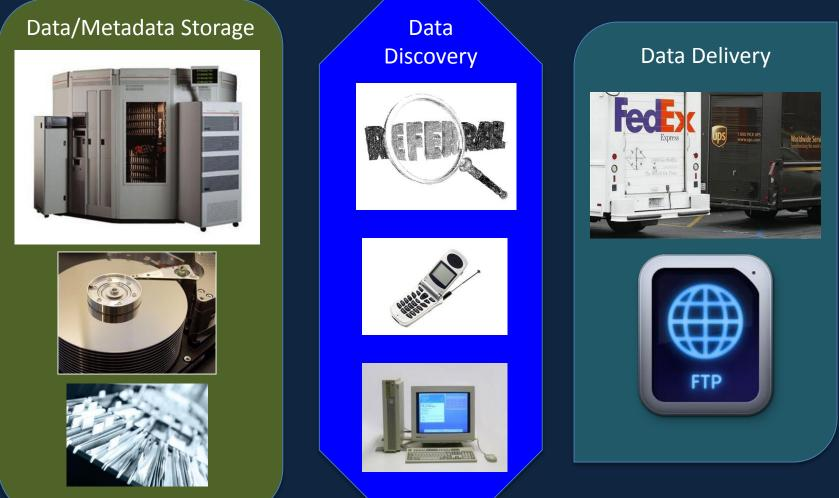
- Securely maintain community reference information for a long period
- Facilitate "easy" discovery of holdings
- Enable "simple" access to holdings
- Provide the community with the capability to build upon or reproduce the research of others

Evolution of RDA services 1960s to early 1990s – Data Specialist Driven

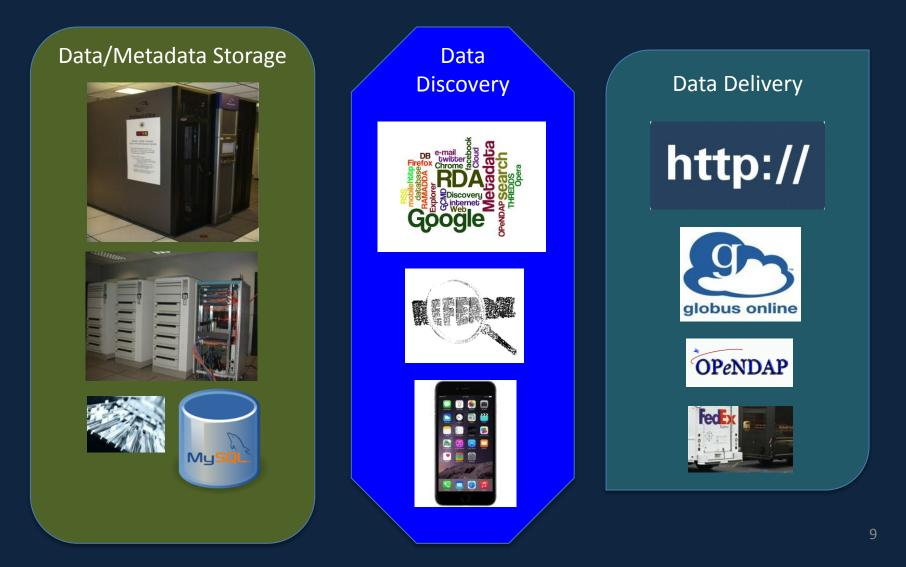


Evolution of RDA services

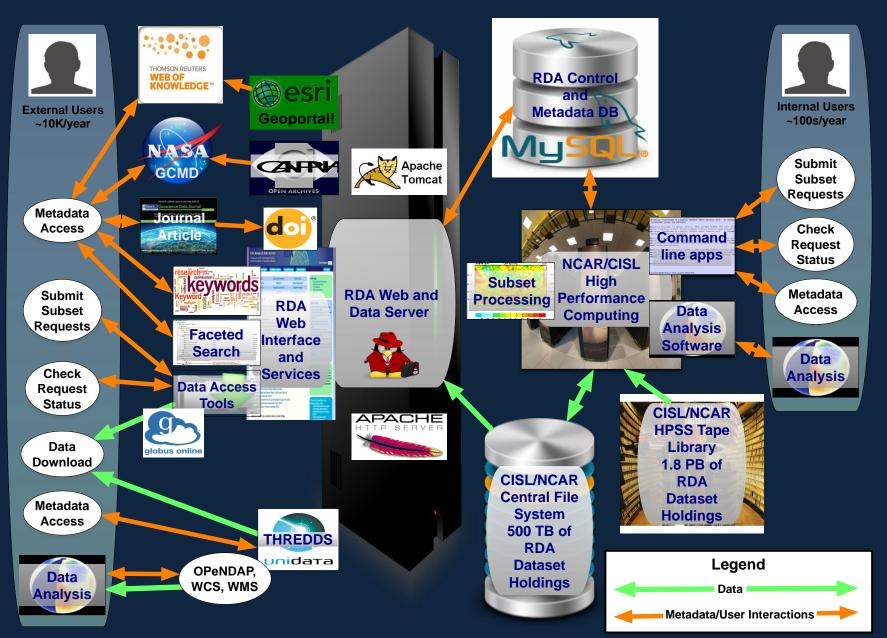
Mid 1990s to Early 2000s – Data Specialist Driven



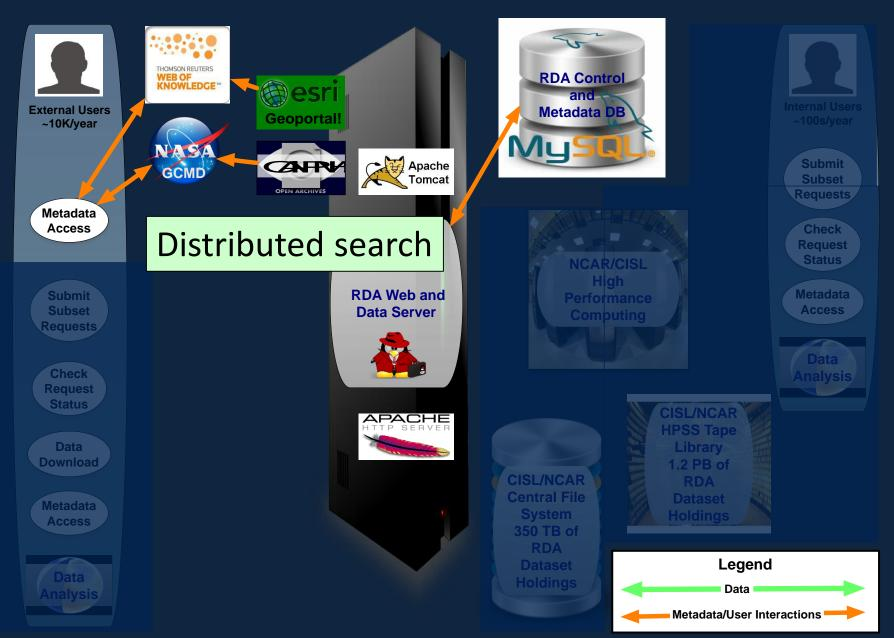
Evolution of RDA services Mid 2000s to Present – Metadata Driven



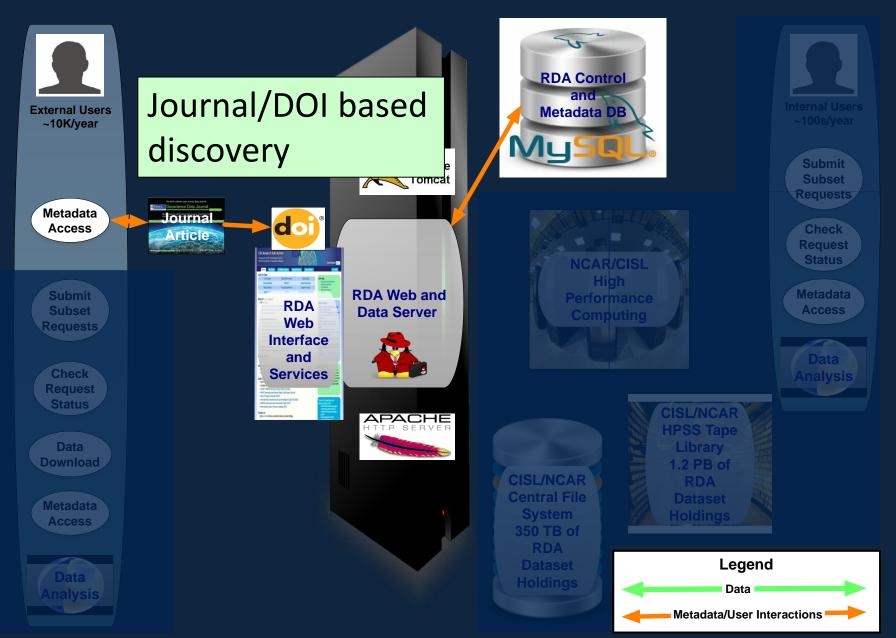
Current RDA Services



RDA Data Discovery Pathways



RDA Data Discovery Pathways



RDA Data Discovery Pathways -Server Generated Data Citation

How to Cite This				
Dataset:				
RIS				
BibTeX				

Compo, G. P., and Coauthors, 2009: NOAA CIRES Twentieth Century Global Reanalysis Version 2. Research Data Archive at the National Center for Atmospheric Research, Computational and Information Systems Laboratory, Boulder, CO. [Available online at http://dx.doi.org/10.5065/D6QR4V37.] Accessed⁺ dd mmm yyyy. *Please fill in the "Accessed" date with the day, month, and year (e.g. - 5 Aug 2011) you last accessed the data from the RDA. Bibliographic citation shown in American Meteorological Society (AMS) * style

Get a customized data citation

Dataset:

NOAA CIRES Twentieth Century Global Reanalysis Version 2⁽²⁾ (ds131.1)

Your Access History for July 2013:

Choose a day to get a citation for this dataset. You will also see more details about your downloads on that day, which will help you verify that this is the citation you want.

July 2013							
Sun	Mon	Tue	Wed	Thu	Fri	Sat	
	1	2	<u>3</u>	4	5	6	
7	8	9	10	11	12	13	
14	15	16	17	18	19	20	
21	22	23	24	25	26	27	
28	29	30	31				

For Data Accessed on 2013-07-03:

Dataset Citation:



Compo, G. P., et al. 2009. NOAA CIRES Twentieth Century Global Reanalysis Version 2. Research Data Archive at the National Center for Atmospheric Research, Computational and Information Systems Laboratory. http://dx.doi.org/10.5065/D6QR4V37. Accessed 3 Jul 2013. Bibliographic citation shown in Federation of Earth Science Information Partners (ESIP) + style

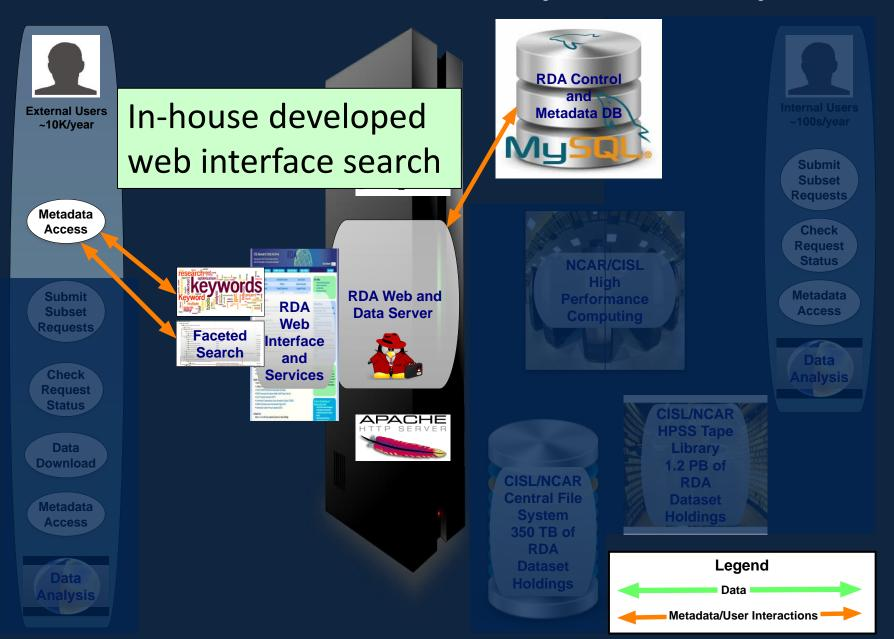
Data	Access	Detail:
------	--------	---------

1 subset request:

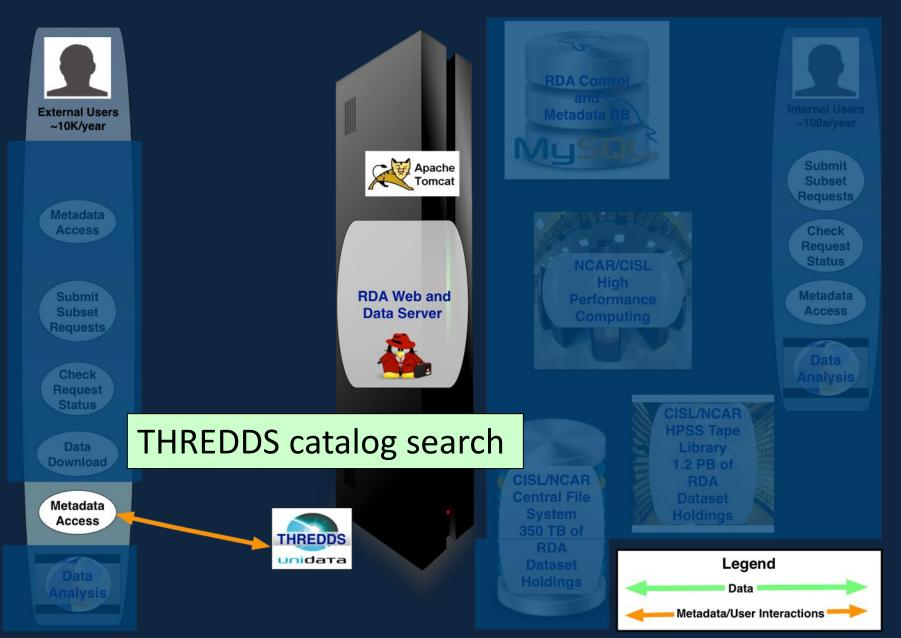
• 18 files, 3.44 MB Date Limits Parameter

- 1975-06-15 00:00 to 1975-06-30 12:00
- : TMP

RDA Data Discovery Pathways



RDA Data Discovery Pathways



RDA Data Discovery Pathways -Advise User of Best Dataset Collection(s) to Support Needs

Site-wide Search



inform • compare • discover

CLIMATE DATA ANALYSIS TOOLS MODEL EVALUATION EXPERT CONTRIBUTORS ABOUT

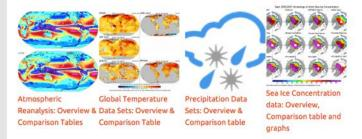
Data Discovery Guided by Experts > > Search and access 174 data sets covering the Atmosphere. Ocean, Land and more, Explore climate

indices, reanalyses and satellite data and understand their application to climate model metrics. This is the only data portal that combines data discovery, metadata, figures and world-class expertise on the strengths, limitations and applications of climate data. Discover it now.

See data pages with guidance from these experts:



Data Set Overviews > > Compare the attributes, strengths and limitations of multiple data sets.





Multiply the impact of your work by announcing new data sets and sharing your knowledge of the strengths, limitations and applications of particular data sets.

Ways to make an impact

Become a registered user of this site

Contribute a data set & assessment

Post a comment to any data set

SHARE CLIMATE DATA GUIDE



Advancing Reanalysis

ABOUT ATMOSPHERE OCEAN OBSERVATIONS ACTIVITIES

Reanalyses.org Home Page

Welcome to the Reanalyse s site. Recently, you may have heard about a new internet security weakness, known as Heartbleed, which is impacting some websites. There is no indication that Heartbleed has bee used against reanalyses.org or that any personal information has ever been at risk. However, we are asking users to change their current password out of an abundance of cautio to ensure the protection of your informatio



Reanalysis is a scientific method for developing a comprehensive record of how weather and climate are changing over time. In it, observations and a numerical model that simulates one or more aspects of the Earth system are combined objectively to generate a synthesized estimate of the state of the system. A reanalysis twoically extends over several decades or longer, and covers the entire globe including for monitoring and comparing current climate conditions with those of the past, identifying the causes of climate research and services, including for monitoring and comparing current climate conditions with those of the past, identifying the causes of climate variations and change, and preparing climate predictions. Information derived from reanalyses is also being used increasingly in commercial and business applications in sectors such as energy, agriculture, water resources, and insurance.

Using a collaborative Wiki framework, the goal of reanalyses.org is to facilitate comparison between reanalysis and observational datasets. Evaluative content provided by reanalysis developers, observationalists, and users; and links to detailed data descriptions, data access methods, analysis and plotting tools, and dataset references are available Discussions of the recovery of observations to improve reanalyses is also a focus. The wiki framework encourages scientific discussion between members of reanalyses org and other reanalysis users.

Highlights

International Surface Pr Databank Contributing

Organizat


01/27/2015

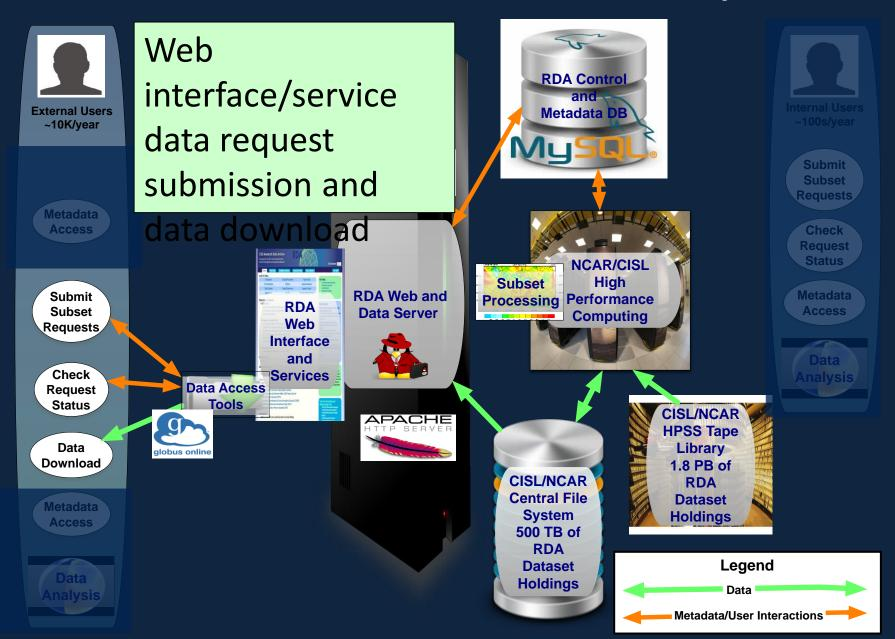
Reanalysis

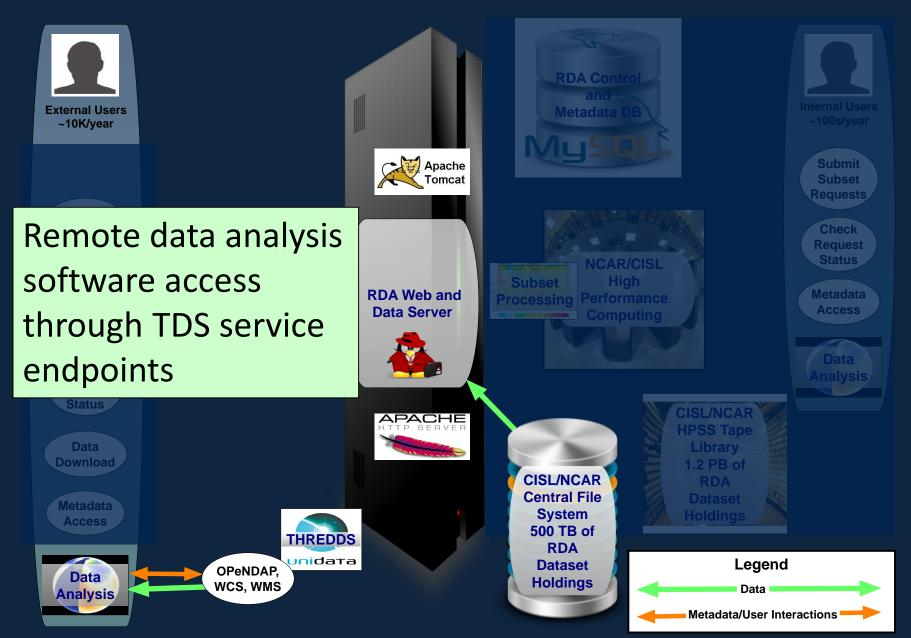
01/15/2015

ces between CGCM, Reanalysis and Observational multidecadal variability Discussion Page

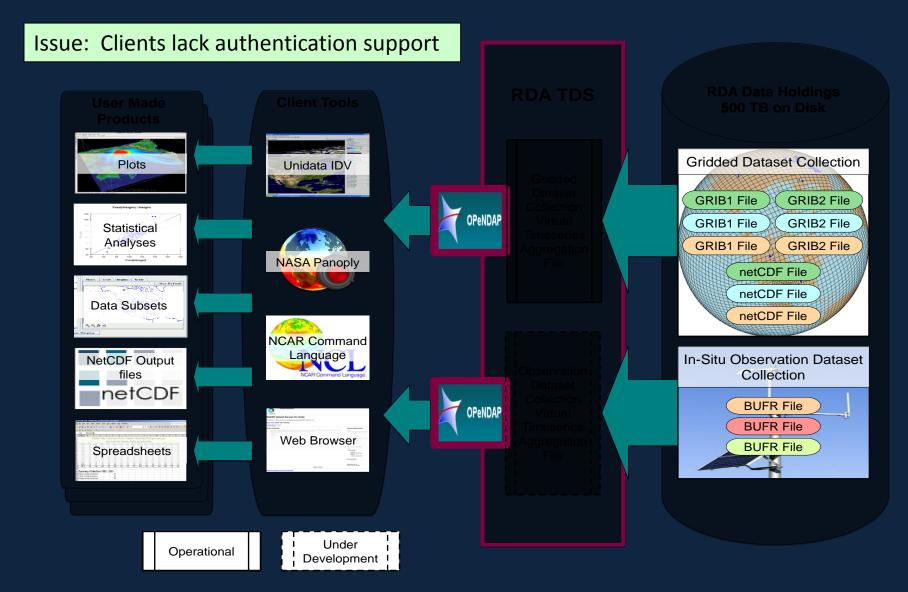
alyses Intercomparison Tool (WRIT) BAMS article Tools (WRIT http://journals.ametsoc.org/doi/abs/10.1175/BAMS-D-13-00192.1 Link to WRIT tools

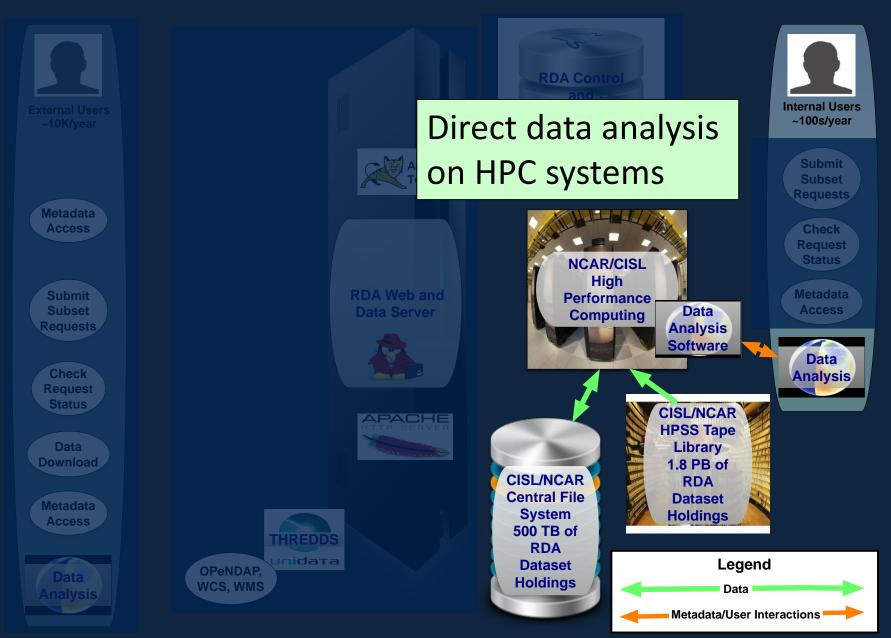




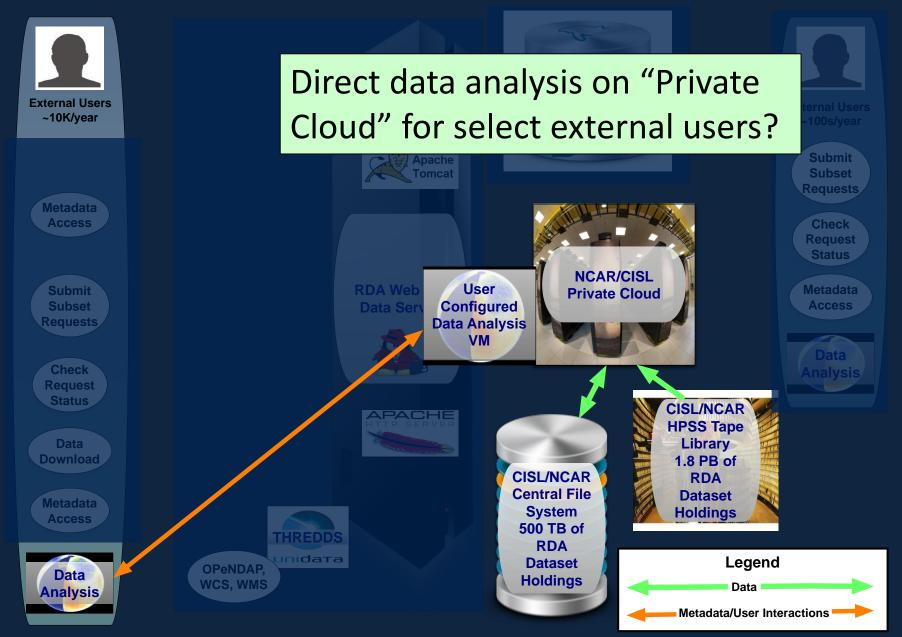


-Unidata TDS Dataset Collection Virtual Aggregations





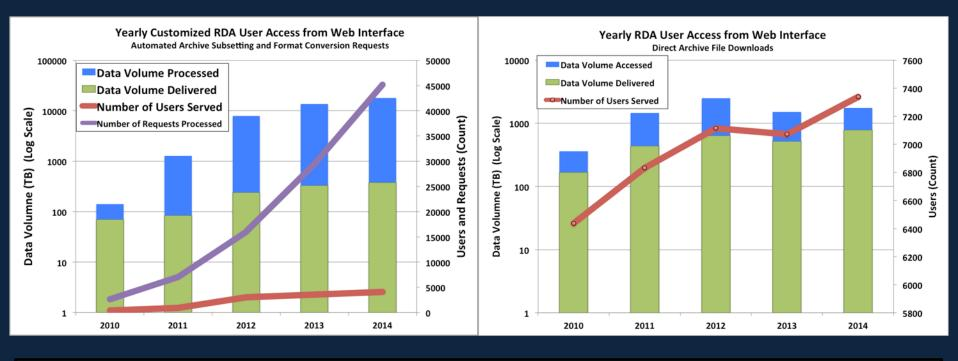
Future RDA Data Access Pathways



Format management and usage

- Archive files stored in native data formats
 - GRIB-1, GRIB-2, netCDF, HDF, BUFR, various binary and ASCII formats
 - Archive may be restructured, depending on end-user research needs
 - Time-series for single variable, or synoptic-time arrangement
 - Climate research <u>versus</u> weather research preference!
 - Prefer on-demand format conversion over maintaining datasets in multiple formats
 - Offer format transformation as an output option
 - Leverage protocols (e.g. OPeNDAP) that make data-format transparent to the end user

Current Services Overview – Usage metrics



In 2014

- 17+ PB (virtual) processing
- 4000 users received data subsetting and format conversion services
- 45K requests were processed and 380 TB of data delivered
- 7300 users downloaded 750TB of data from archive files
- Metrics are now being collected to determine user data discovery pathways and TDS use

Policies (User Registration, Access/Use, Licensing, Limits, T&Cs)

- User Profile provided during registration (RDA only)
 - Email address
 - First and Last Name
 - Organization
 - Country
 - Agree to UCAR Corporate Terms of Use
 - Special Authorizations (access to restricted datasets)
- Implement requirements per third party policy agreements
 - Enable RDA to hold and serve unique research products
- Analyze metrics as a basis for scientific impact assessment and economic justification
- Free and open access to all archive holdings
 - We reserve the right to request payment Why?

Policies (User Registration, Access/Use, Licensing, Limits, T&Cs)

- Future Might instantiate access control to services in tiered levels – dependent on resource strain.
 - Highest priority for NCAR and NSF supported education and research
 - Broadly support all US users
 - Use unused capacity for world-wide service

Future Directions

• Improve data access

- General GLOBUS connect access for all RDA holdings
- Expand OPeNDAP and OGC based access
- ESGF integration of RDA archives with climate model data
- Data brokering e.g. distributed satellite data matchup service with marine surface observations (ICOADS)
- Improve data discovery
 - More data journal articles and RDA DOIs
 - Additional metadata standards available through harvestable endpoints ISO 19115
 - Use web standards (e.g. defined by Schema.org) to support discoverability by commercial search engines
- Support "single-sign-on" identity management
- Tutorial videos to enhance consulting with user forum (,YouTube, edx.org)
- More hosted data processing
 - Improved multi-node/MPI data preparation
 - Sub-setting, format conversion, customized file structures
 - Private "tiered" cloud structure for non-HPC users
 - Data analysis (analytics, regridding, user code execution environments)
- Commercial partnerships public cloud
 - Focus on new communities general science interested public, more visualization,



Questions?

http://rda.ucar.edu

Doug Schuster schuster@ucar.edu







